

European Parliament: Conference on Space Traffic Management





Dr Pascal Faucher, Chairman EU SST Directorate of strategy, Defense and security, CNES 23 March 2022

What is EU SST?

EU SST is:

- A working example of multilateral cooperation at the intersection of space safety and space security
- A consortium of 7 Member States* expanding towards a new SST partnership composed of up to 15 Member States of the European Union

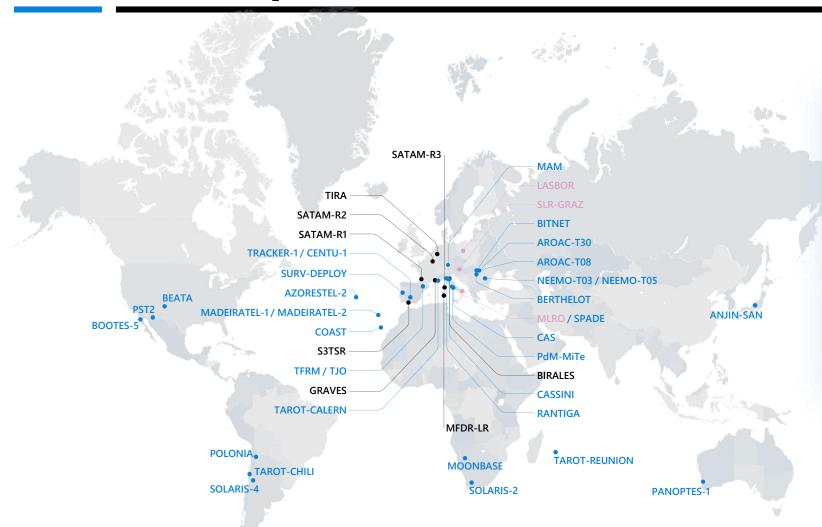
We:

- Are fully **operational 24/7**, we deliver high quality public services to users (CA, RE, FG)
- Perform **research and development** of capabilities to improve the level of performance and autonomy
- Foster innovation and **competitiveness** of the European industry and start-ups, we support the consolidation of a commercial ecosystem around SSA, strengthening strategic autonomy in Europe
- Are **security** relevant (e.g. data sharing) and we take into account the dual dimension
- Mature and expand as a fully-fledge security component of the **EU Space Programme** 2021-2027

^{*}France, Germany, Italy, Poland, Portugal, Romania, Spain



Sensors for space surveillance and tracking



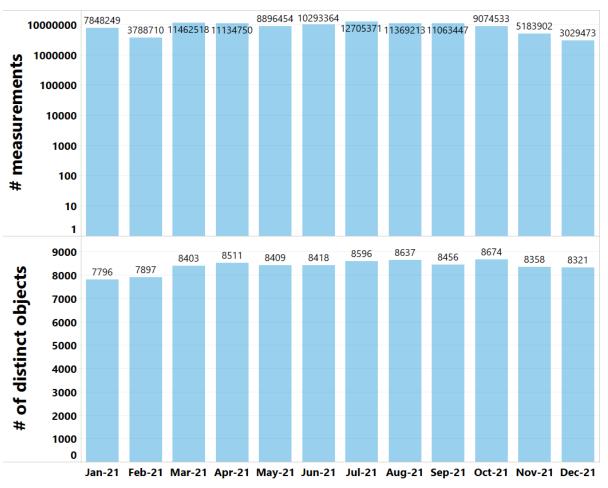
- 3 Lasers
- 8 Radars (2 surveillance, 6 tracking)
- 33 Telescopes (17 surveillance, 16 tracking)

Dual approach which enables the use of sensors of different origins: **scientific, military and commercial**



European database: data sharing in 2021

- Measurements exchanged in year 2021
 - TOTAL:
 - □105 849 984 (>**100** million)
 - □11 457 distinct objects**
 - Average/day
 - □291 598 measurements/day
 - □ 3 595 distinct objects/day
 - Maximum/day
 - □1 832 185 meas. (on 9 Aug)
 - □6 836 distinct objects (on 25 Oct)





^{**} the number of distinct objects observed does not imply they catalogued or even well observed

Service provision • Users

Collision



Fragmentation




These three EU SST services will be open also to non-EU users by end of 2022/beginning of 2023

WITROUSE WILLSON AND AND SPACE GENSAT COS OF SHEET CONTINUE AND SPACE AND SPACE OF SPACE OF SPACE AND SPACE OF SPACE OF

Re-entry

Satellites registered to Collision Avoidance (CA)



LEO

BIROS

TET-1

TANDFM-X

TERRASAR-X

REAKTOR HW.

DEIMOS 1, 2

METOP B, C

UPMSat-2

CHEOPS

TRISAT

Brik-II

187

NFPT-1

Suomi-100

PA7

Sunstorm, W-CUBE

2B, 3A, 3B, 5P, 6A

ION-SCV 1, 2, 3

FossaSat 2E1, 2E2,

2E3, 2E4, 2E5, 2E6

112

HELIOS 2A, 2B SAR-LUPE 1, 2, 3, 4, 5 **VENuS** SARAL CSO-1, 2 **CALIPSO** JASON 3 PLEIADES 1A, 1B **SMOS** BRITE PL-1.PL-2 SENTINEL 1A, 1B, 2A, **FYFSAT ANGELS CERES 1,2,3** ELO3 XR-1, ICEYE-X9, X8, X7, X6, X5, X4, X2, X1, X11 X12, X13, X14, X15, X16 GMS-T. Odin

NETSAT-1,2,3,4

GomX-4A, 4B

Globalstar M065, M066, M069, M070, M071, M072, M073, M074, M075, M076, M077, M078, M079, M080, M081, M082, M083, M084, M085, M086, M088, M089, M090, M091, M092, M093, M094, M095, M096, M097

MEO

GSAT / Galileo 0101, 0102, 0103, 0104, 0201, 0202, 0203, 0204, 0205, 0206, 0208, 0209, 0210, 0211, 0207, 0212, 0213, 0214, 0215, 0216, 0217, 0218, 0219, 0220, 0221, 0222, 0223, 0224

O3B PFM, O3B FM 2, 3, 4, 5, 6, 7, 8, 9, 10, 11, 12, 13, 14, 15, 16, 17, 18, 19, 20

GEO

COMSATBW-1, 2 XTAR-EUR

SPAINSAT

METEOSAT-8, 9, 10,

HYLAS 1, 2, 4

ASTRA 1KR. 1L. 1M. 1N. 1G. 2A. 2C. 2D. 2E, 2F, 2G, 3A, 3B, 5B

AMC 1, 3, 4, 6, 8, 11, 15, 18, 21

SES 1, 2, 3, 4, 5, 6, 7, 8, 9, 10, 11, 12, 14, 15, 16/Govsat-1, 17

NSS 6, 7, 9, 10, 11, 12

SIRIUS 4, QUETZSAT 1, CIEL 2

EDRS-C

ATHENA-FIDUS

SYRACUSE 3A, 3B, 4A

HELLAS-SAT 2, 3, 4

INMARSAT 3F1, 3F2, 3F3, 3F5, 4F1, 4F2, 4F3, AF1, 5F1, 5F2, 5F3, 5F4, GX5, 6F1

EUTELSAT 10A, 16A, 172A, 21B, 25B, 28A, 28B, 36B, 3B, 5WA, 65W, 7WA, 70B, 7A, 7B. 8WB. 9A. 9B. HB 13B, 13C, 13D, KASAT 9A, 12WB, 172B, 7C, 5 WEST B, Konnect, Quantum

BULGARIASAT-1

AMAZONAS 2, 3, 5, HISPASAT 30W-5, 30W-6, 36W-1, 74W-1, 143W-1

Turksat 5B

Commercial

Govern./IGOs

62

Military

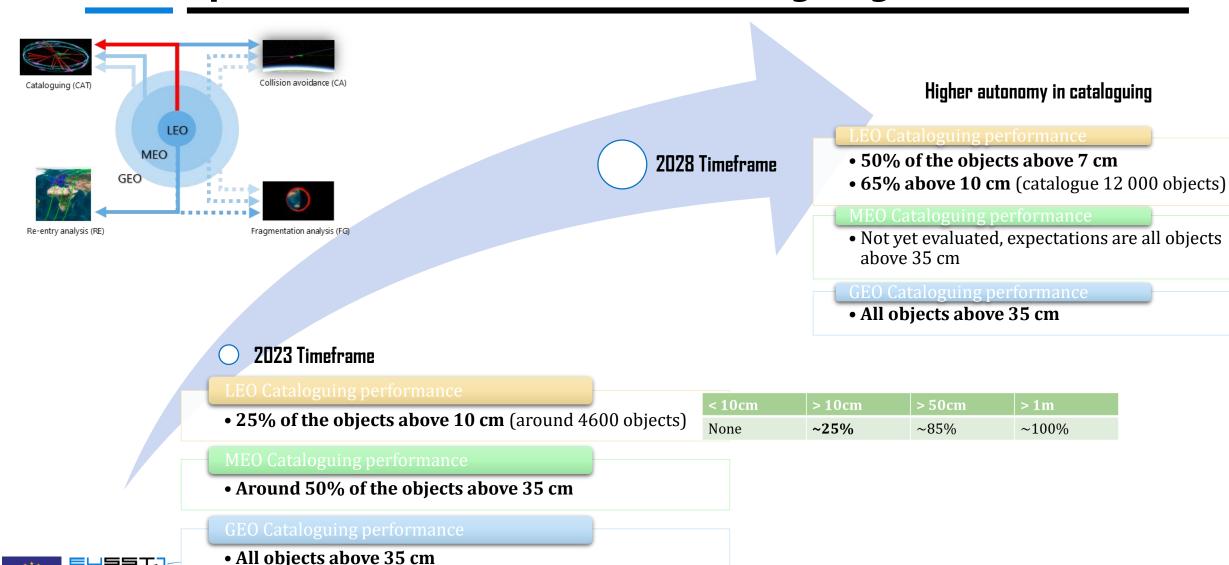
22

Universities / Research

Updated as of 23/03/2022



Strategic autonomy in Europe: Global performance evolution for cataloguing



New strategy to foster European competitiveness

- Six proposals highly supported by industry and start-ups:
 - 1. Accelerate the acquisition of European commercial data for operational purposes
 - 2. Provide new public services relying on European Industry and Start-ups
 - 3. Support R&D on innovative commercial sensors
 - 4. Access to a public catalogue of space objects
 - 5. Provide a European platform for commercial use
 - 6. Establish a European Industry and Start-ups Forum (EISF)



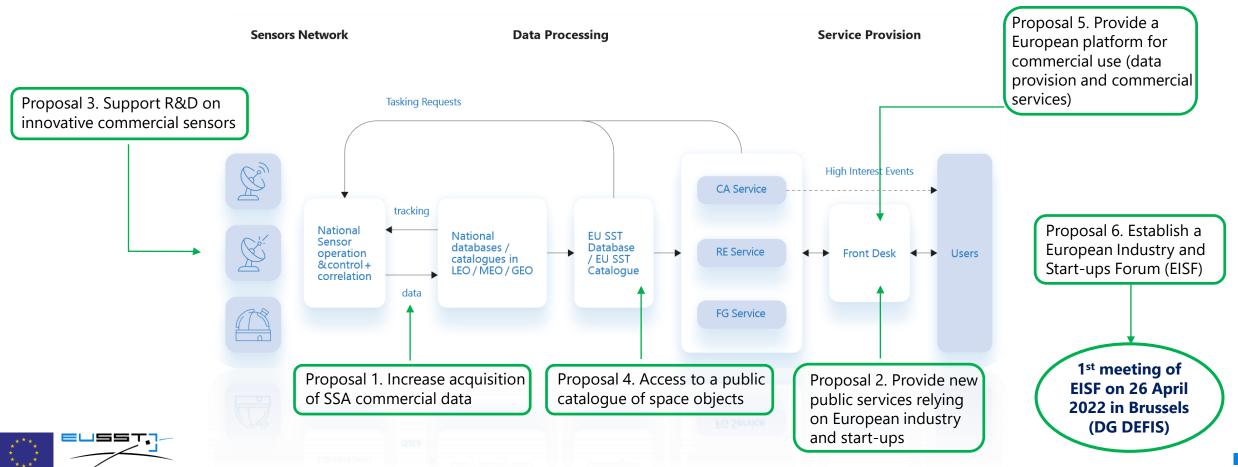
Two workshops with industry in February 2022:

- 152 participants
- 1st workshop on operations
- 2nd workshop on R&D



European industry intervenes in all the EU SST value chain from R&D activities to operations

■ 80% of the funding is currently subcontracted to the industry, in addition to the important funding of Member States in the SSA domain (e.g. France 2030, Italy PNRR)



Conclusions

- Fully **operational capability 24/7**, the "best available SSA service in the world" (UK operator)
- Priority is to develop a **European strategic autonomy** in space surveillance and tracking of space objects in all orbit regimes with an incremental approach (e.g. 10 cm in LEO)
- New strategy to foster European **industry and start-ups** competitiveness
- Considered as the operational capability for the EU STM approach, EU SST will implement some actions proposed in the **joint communication on STM** by European Commission and High Representative of the Union for Foreign Affairs and Security Policy



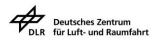


Thank you



















General Information

www.eusst.eu

